U.S. DEPARTMENT OF HOMELAND SECURITY Federal Emergency Management Agency National Flood Insurance Program



ELEVATION CERTIFICATE

Important: Follow the instructions on pages 1-9.

Copy all pages of this Elevation Certificate and all attachments for (1) community official, (2) insurance agent/company, and (3) building	Copy all	I pages of this Elevation	Certificate and all attachment	ts for (1) community	official. (2) insurance agent/company.	and (3) building ow
--	----------	---------------------------	--------------------------------	----------------------	--	---------------------

[insurance a		ANCE COMPANY LISE
SECTION A – PROPERTY INFORMATION A1. Building Owner's Name						FOR INSURANCE COMPANY US Policy Number:		
JORDAN SEBAST							1 oney Num	
A2. Building Street Address (including Apt., Unit, Suite, and/or Bldg. No.) or P.O. Route and Box No. 610 BROADWAY STREET					Company N	IAIC Number:		
City				State			ZIP Code	ne finn hann an a' hagi tara in eratu bahani mendera
LONGBOAT K				Florida			34228	
A3. Property Description (Lot and Block Numbers, Tax Parcel Number, Legal Description, etc.) PARCEL # 7771700007								
A4. Building Use (A4. Building Use (e.g., Residential, Non-Residential, Addition, Accessory, etc.) RESIDENTIAL							
A5. Latitude/Longit	A5. Latitude/Longitude: Lat. 27 26 11.7 Long. 82 41 00.1 Horizontal Datum: NAD 1927 X NAD 1983							
		hs of the building if the						
A7. Building Diagra								
		pace or enclosure(s):						
					077 00 00 4			
		space or enclosure(s)						
		ood openings in the cr) foot above	adjacent gra	ide 2
		penings in A8.b		747.00 sq ir	1			
d) Engineered	d) Engineered flood openings? Yes No							
A9. For a building w	vith an attach	ned garage:						
a) Square foot	age of attach	ed garage		0.00 sq ft				
b) Number of p	ermanent flo	ood openings in the at	tached g	arage within	1.0 foot above	e adjacent g	grade 0	
c) Total net are	a of flood op	penings in A9.b		0.00 sq	in			
d) Engineered	flood openin	gs? 🗌 Yes 🖂 N	lo					
SECTION B – FLOOD INSURANCE RATE MAP (FIRM) INFORMATION								
B1. NFIP Communi	ty Name & C	community Number		B2. County	Name			B3. State
TOWN OF LONGB	OAT KEY 12	5126		MANATEE	COUNTY			Florida
B4. Map/Panel Number	B5. Suffix	B6. FIRM Index Date	Effe	M Panel ective/ vised Date	B8. Flood Zone(s)		Base Flood El Zone AO, use	evation(s) Base Flood Depth)
12081C0291	E	03-17-2014	03-17-2	2014	AE		9.0'	
B10. Indicate the source of the Base Flood Elevation (BFE) data or base flood depth entered in Item B9:								
B11. Indicate elevation datum used for BFE in Item B9: NGVD 1929 X NAVD 1988 Other/Source:								
B11. Indicate elevation datum used for BFE in Item B9: □ NGVD 1929 NAVD 1988 Other/Source: B12. Is the building located in a Coastal Barrier Resources System (CBRS) area or Otherwise Protected Area (OPA)? □ Yes No								
Designation Date: MIACES CBRS COPA								
-							NOV C	NGBOAT KEY
FEMA Form 086-0-33	(7/15)	R	eplaces	all previous e	ditions.	Pk	0	Form Page 1 of 6

					008 November 30, 2018			
IMPORTANT: In these spaces, copy the corresponding information from Section A.					FOR INSURANCE COMPANY USE			
Building Street Address (including Apt., Unit, Suite, and/or Bldg. No.) or P.O. Route and Box No. 610 BROADWAY STREET				Policy Number:				
CityStateZIP CodeLONGBOAT KEYFlorida34228					Number			
SECTION C – BUILI	REQUIR	ED)						
	C1. Building elevations are based on: Construction Drawings* Building Under Construction* Finished Construction							
*A new Elevation Certificate will be require	d when construction of t	he building is complete.			hed Construction			
C2. Elevations – Zones A1–A30, AE, AH, A (with BFE), VE, V1–V30, V (with BFE), AR, AR/A, AR/AE, AR/A1–A30, AR/AH, AR/AO. Complete Items C2.a–h below according to the building diagram specified in Item A7. In Puerto Rico only, enter meters. Benchmark Utilized: V 689 Vertical Datum: NAVD 88 DATUM								
Indicate elevation datum used for the elevation		A CONTRACTOR OF A CONTRACTOR O	//					
□ NGVD 1929 🖾 NAVD 1988	, .	Th) below.						
Datum used for building elevations must be		for the BFE.						
					easurement used.			
a) Top of bottom floor (including basemen	t, crawlspace, or enclose	ure floor)	2.30	⊠ feet	meters			
b) Top of the next higher floor			4.30	⊠ feet	meters			
c) Bottom of the lowest horizontal structure	al member (V Zones onl	y)	N/A	feet	meters			
d) Attached garage (top of slab)			N/A	🗌 feet	meters			
 e) Lowest elevation of machinery or equip (Describe type of equipment and location) 	ment servicing the build on in Comments)	ing	3.10	🔀 feet	meters			
f) Lowest adjacent (finished) grade next to	building (LAG)		2.30	🔀 feet	meters			
g) Highest adjacent (finished) grade next t	o building (HAG)		3.00	🔀 feet	meters			
h) Lowest adjacent grade at lowest elevati	on of deck or stairs, incl	uding	2.30	V foot	- metere			
structural support				∑ feet	meters			
		OR ARCHITECT CERTI						
This certification is to be signed and sealed by a l certify that the information on this Certificate re statement may be punishable by fine or impriso	epresents my best effort	s to interpret the data avai	by law to d lable. I ur	certify elev nderstand t	ation information. hat any false			
Were latitude and longitude in Section A provide	-	-		Check her	e if attachments.			
Certifier's Name ERIC S SMITH	License Num PSM # 6929	iber		En	55			
Title OWNER, PSM				163	101			
Company Name TLS SURVEYORS AND MAPPERS, INC.					eal			
Address 1460 ALADDIN ROAD		τ			ere			
City BROOKSVILLE	State Florida	ZIP Code 34609		**********	Tration of the and			
Signature	Date 08-16-2017	Telephone (352) 277-6550	Ext.					
Copy all pages of this Elevation Certificate and all	attachments for (1) comr	nunity official, (2) insurance	agent/co	mpany, an	d (3) building owner.			
Comments (including type of equipment and loc THERE ARE 2 FLOOD VENTS, ONE IS 22"X22 SERVICING THE BUILDING IS THE HOT WAT	AND THE OTHER IS	16"X16" TOTAL SQ IN= 7		S. THE LC	WEST UTILITY			

ELEVATION CERTIFICATE

BUILDING PHOTOGRAPHS

See Instructions for Item A6.

OMB No. 1660-0008 Expiration Date: November 30, 2018

IMPORTANT: In these spaces, copy	FOR INSURANCE COMPANY USE		
Building Street Address (including Apt. 610 BROADWAY STREET	Policy Number:		
City	State	ZIP Code	Company NAIC Number
LONGBOAT KEY	Florida	34228	

If using the Elevation Certificate to obtain NFIP flood insurance, affix at least 2 building photographs below according to the instructions for Item A6. Identify all photographs with date taken; "Front View" and "Rear View"; and, if required, "Right Side View" and "Left Side View." When applicable, photographs must show the foundation with representative examples of the flood openings or vents, as indicated in Section A8. If submitting more photographs than will fit on this page, use the Continuation Page.




Photo One Caption NORTH SIDE VIEW

14-AUGUST-2017

Clear Photo One




Photo Two Caption SOUTH SIDE VIEW

14-AUGUST-2017

Clear Photo Two

ELEVATION CERTIFICATE

BUILDING PHOTOGRAPHS

Continuation Page

OMB No. 1660-0008 Expiration Date: November 30, 2018

IMPORTANT: In these spaces, copy	FOR INSURANCE COMPANY USE		
Building Street Address (including Ap 610 BROADWAY STREET	Policy Number:		
City	State	ZIP Code	Company NAIC Number
LONGBOAT KEY	Florida	34228	

If submitting more photographs than will fit on the preceding page, affix the additional photographs below. Identify all photographs with: date taken; "Front View" and "Rear View"; and, if required, "Right Side View" and "Left Side View." When applicable, photographs must show the foundation with representative examples of the flood openings or vents, as indicated in Section A8.




Photo Three Caption EAST SIDE VIEW

14-AUGUST-2017




Photo Four Caption WEST SIDE VIEW

14-AUGUST-2017

