U.S. DEPARTMENT OF HOMELAND SECURITY Federal Emergency Management Agency National Flood Insurance Program

OMB No. 1660-0008 Expiration Date: November 30, 2022

ELEVATION CERTIFICATE

Important: Follow the instructions on pages 1–9.

Copy all pages of this Elevation Certificate and all attachments for (1) community official, (2) insurance agent/company, and (3) building owner.

| SECTION A - PROPERTY INFORMATION | | | | FOR INSUR | ANCE COMPANY USE | |
|--|---------------------------|-----------|-----------------------|----------------------|--------------------|---------------------|
| A1. Building Owner's Name | | | | Policy Numi | per: | |
| Peacock Nest in Historical Villag | | | | | | |
| A2. Building Street Address (inc Box No. | luding Apt., Unit, Suite, | and/or | Bldg. No.) o | r P.O. Route and | Cómpany N | AIC Number: |
| 581 Cedar Street | | | | | | |
| City | | | State | | ZIP Code | |
| Longboat Key | | | Florida | · | 34228 | |
| A3. Property Description (Lot an Longbeach at Longboat Key, Blo | | | - | gal Description, etc | S.) | : |
| A4. Building Use (e.g., Resident | tial, Non-Residential, A | ddition, | Accessory, e | etc.) Residentia | ıl | |
| A5. Latitude/Longitude: Lat. 27 | 7°26'07.25" N L | .ong. 8 | 2°40'58.01"W | / Horizontal | Datum: NAD 1 | 927 🗵 NAD 1983 |
| A6. Attach at least 2 photograph | ns of the building if the | Certifica | ate is being u | sed to obtain flood | insurance. | |
| A7. Building Diagram Number | 6 | | | | | |
| A8. For a building with a crawlsr | pace or enclosure(s): | | | | | 4 |
| a) Square footage of crawls | space or enclosure(s) | | | 839.00 sq ft | | |
| b) Number of permanent flo | od openings in the crav | vlspace | or enclosure | e(s) within 1.0 foot | above adjacent gra | ide 14 |
| c) Total net area of flood op | enings in A8.b | | 847.00 sq in | | RECE | IVED |
| d) Engineered flood opening | gs? ☐ Yes ☒ No |) | | | | |
| DFC 2 0 2022 | | | | 0 2022 | | |
| A9. For a building with an attached garage: N/A as # TOWN OF LONGBOAT KEY | | | | | | |
| a) Square footage of attached garage N/A sq ft Planning, Zoning & Building b) Number of permanent flood openings in the attached garage within 1.0 foot above adjacent grade N/A | | | | | | |
| | | cnea ga | | | acent grade N/A | |
| c) Total net area of flood op | enings in A9.b | | N/A sq | in | | |
| d) Engineered flood opening | gs? ☐ Yes ☒ No | ı | | | | |
| SECTION B FLOOD INSURANCE RATE MAP (FIRM) INFORMATION | | | | | | |
| B1. NFIP Community Name & Co | | 00.01 | B2. County | | | B3. State |
| Town of Longboat Key - 125120 | | | Manatee | | | Florida |
| B4. Map/Panel B5. Suffix | B6. FIRM Index | B7 FIR | M Panel | B8. Flood | B9. Base Flood E | levation(s) |
| Number Bo. Guilla | Date | Effe | ective/ vised Date | Zone(s) | | e Base Flood Depth) |
| 12081C0291 F | 08-10-2021 | 08-10-2 | | AE | 8 | |
| | | | | | | |
| B10. Indicate the source of the Base Flood Elevation (BFE) data or base flood depth entered in Item B9: | | | | | | |
| ☐ FIS Profile ☑ FIRM ☐ Community Determined ☐ Other/Source: | | | | | | |
| B11. Indicate elevation datum used for BFE in Item B9: NGVD 1929 NAVD 1988 Other/Source: | | | | | | |
| B12. Is the building located in a Coastal Barrier Resources System (CBRS) area or Otherwise Protected Area (OPA)? 🗌 Yes 🗵 No | | | | | | |
| Designation Date: CBRS OPA | | | | | | |
| | | | | | | |
| | | | | | | |


PF

ELEVATION CERTIFICATE

OMB No. 1660-0008 Expiration Date: November 30, 2022

| ELLYATION CENTIL IDATE | | | Expiration D | ate. November 50, 2022 | |
|---|---|--|---------------------------------|--|--|
| IMPORTANT: In these spaces, copy the corresponding information from Section A. | | | | FOR INSURANCE COMPANY USE | |
| Building Street Address (including Apt., Unit, Suite, and/or Bldg. No.) or P.O. Route and Box No. 581 Cedar Street | | | | ber: | |
| City | State Z | IP Code | Company N | IAIC Number | |
| Longboat Key | Florida 3 | 4228 | | | |
| I | DING ELEVATION INFORM | | | | |
| C1. Building elevations are based on: Co | onstruction Drawings* B d when construction of the bui | uilding Under Constru Iding is complete. | uction* X | Finished Construction | |
| C1. Building elevations are based on: *A new Elevation Certificate will be required. C2. Elevations – Zones A1–A30, AE, AH, A (w. Complete Items C2.a–h below according to Benchmark Utilized: Manatee County BM Indicate elevation datum used for the elevation. NGVD 1929 X NAVD 1988 | ith BFE), VE, V1–V30, V (with the building diagram specific | BFE), AR, AR/A, AR ed in Item A7. In Puer | /AE, AR/A1–A to Rico only, e | A30, SRIAH, ARIAO. enter meter | |
| Benchmark Utilized: Manatee County BM | 112-88-12 Vertical Datu | m: <u>NAVD 1988</u> | | - COPY FILE PLAN | |
| Indicate elevation datum used for the eleva | ations in items a) through h) be | elow. | | Reconst | |
| ☐ NGVD 1929 ☑ NAVD 1988 ☐ | Other/Source: | - DEE | | 74 | |
| Datum used for building elevations must be | e the same as that used for the | e BFE. | Check th | ne measurement used. | |
| a) Top of bottom floor (including basemen | t. crawlspace, or enclosure flo | or) | 4.1 × | feet meters | |
| b) Top of the next higher floor | , o. a.m. op accept on o.m. o. | ., | 14.3 | feet | |
| , , | -1 | | N/A 🗵 | | |
| c) Bottom of the lowest horizontal structure | al member (v Zones only) | | N/A 🔀 | | |
| d) Attached garage (top of slab) | | | <u> 19/A</u> | ieer 🔲 metera | |
| e) Lowest elevation of machinery or equip (Describe type of equipment and location | ment servicing the building on in Comments) | | 13.8 | feet meters | |
| f) Lowest adjacent (finished) grade next to | o building (LAG) | | 3.7 | feet meters | |
| g) Highest adjacent (finished) grade next t | to building (HAG) | | 3.9 | feet meters | |
| h) Lowest adjacent grade at lowest elevate structural support | ion of deck or stairs, including | | 3.8 | feet meters | |
| SECTION D – SURVEYOR, ENGINEER, OR ARCHITECT CERTIFICATION | | | | | |
| This certification is to be signed and sealed by a land surveyor, engineer, or architect authorized by law to certify elevation information. I certify that the information on this Certificate represents my best efforts to interpret the data available. I understand that any false statement may be punishable by fine or imprisonment under 18 U.S. Code, Section 1001. | | | | | |
| Were latitude and longitude in Section A provide | | | Chec | k here if attachments. | |
| Certifier's Name | License Number | | 1/. | ellalel | |
| Kenneth C. Kolarik | 5116 | | 1 Cm | el Carel | |
| Title Professional Surveyor & Mapper | RECE | VED | | #5116 Place | |
| Company Name SEPI Engineering & Construction,Inc. | DEC 20 | 2022 | | Ŝeal | |
| | TOWN OF LON | GBOAT KEY | \bot ? | | |
| Address 503 8th Avenue West | Planning, Zoning | | | Here | |
| City | State | ZIP Code | | The same of the sa | |
| Palmetto | Florida | 34221 | ''' | and the state of t | |
| Signature / Cull Cult | Date 11-18-2022 | Telephone (941) 722-4561 | Ext. 4563 | | |
| Copy all pages of this Elevation Certificate and all | attachments for (1) community | official, (2) insurance | agent/compar | ny, and (3) building owner. | |
| Comments (including type of equipment and loc A8). Each vent is created by turning a cement be opening of 60.5 square inches. 14 vents x 60.5 C2e). The lowest level of equipment servicing the THIS PROJECT WAS STARTED PRIOR TO THE TO PER MAP/PANEL 12081C0291E, EFFECT PROPERTY NOW HAS A REF. = 8 AND A DEFE | olock sideways in the foundation of square inches = 847 square in the building is an A/C unit on a the FEMA MAP CHANGE ANI TIVE DATE 3/17/2014. THE F | on, creating 2 opening inches total. raised platform on the DELEVATION REQU REVISION WAS DON | e left side of t | he house. ARE BFE = 9 AND DFE | |





ELEVATION CERTIFICATE

OMB No. 1660-0008 Expiration Date: November 30, 2022

| IMPORTANT: In these spaces, copy the correspon | FOR INSURANCE COMPANY USE | | | |
|---|---|--|--|--|
| Building Street Address (including Apt., Unit, Suite, a 581 Cedar Street | Policy Number: | | | |
| City Longboat Key | | ZIP Code 34228 | Company NAIC Number | |
| SECTION E – BUILDING E FOR ZO | LEVATION INFORMA NE AO AND ZONE A (| | REQUIRED) | |
| For Zones AO and A (without BFE), complete Items I complete Sections A, B, and C. For Items E1–E4, use enter meters. E1. Provide elevation information for the following ar the highest adjacent grade (HAG) and the lowes a) Top of bottom floor (including basement, crawlspace, or enclosure) is b) Top of bottom floor (including basement, crawlspace, or enclosure) is E2. For Building Diagrams 6–9 with permanent flood the next higher floor (elevation C2.b in the diagrams) of the building is E3. Attached garage (top of slab) is E4. Top of platform of machinery and/or equipment servicing the building is | E1–E5. If the Certificate a natural grade, if available and check the appropriate adjacent grade (LAG). I openings provided in S | is intended to support a cole. Check the measure boxes to show whether the property of the color | r the elevation is above or below a below the HAG. below the LAG. g (see pages 1–2 of Instructions), a below the HAG. below the HAG. c below the HAG. below the HAG. c below the HAG. c below the HAG. c below the HAG. | |
| SECTION E - PROPERTY O | WNER (OR OWNER'S F | REPRESENTATIVE) CE | ERTIFICATION | |
| SECTION F – PROPERTY OWNER (OR OWNER'S REPRESENTATIVE) CERTIFICATION The property owner or owner's authorized representative who completes Sections A, B, and E for Zone A (without a FEMA-issued or community-issued BFE) or Zone AO must sign here. The statements in Sections A, B, and E are correct to the best of my knowledge. | | | | |
| Property Owner or Owner's Authorized Representative | ve's Name | | | |
| Address | City | St | ate ZIP Code | |
| Signature | Date | Те | lephone | |
| Comments | | TOV Pla | RECEIVED DEC 20 2022 VN OF LONGBOAT KEY anning, Zoning & Building | |
| | | | ☐ Check here if attachments. | |

ELEVATION CERTIFICATE

OMB No. 1660-0008 Expiration Date: November 30, 2022

| | | Expiration Bate: Note in Set Col 1011 |
|--|--|---|
| IMPORTANT: In these spaces, copy the corre | esponding information from Section A. | FOR INSURANCE COMPANY USE |
| Building Street Address (including Apt., Unit, S | uite, and/or Bldg. No.) or P.O. Route and Bo | x No. Policy Number: |
| 581 Cedar Street | | |
| City | State ZIP Code | Company NAIC Number |
| Longboat Key | Florida 34228 | |
| | ON G - COMMUNITY INFORMATION (OPT | IONAL) |
| | n Certificate. Complete the applicable item(s) ter meters. | and sign below. Check the measurements |
| engineer, or architect who is authoriz data in the Comments area below.) | en from other documentation that has been ed by law to certify elevation information. (In | ndicate the source and date of the elevation |
| or Zone AO. | | ut a FEMA-issued or community-issued BFE) |
| G3. The following information (Items G4- | -G10) is provided for community floodplain m | nanagement purposes. |
| G4. Permit Number | G5. Date Permit Issued | G6. Date Certificate of Compliance/Occupancy Issued |
| G7. This permit has been issued for: | New Construction ☐ Substantial Improve | ment |
| G8. Elevation of as-built lowest floor (including of the building: | g basement) | feet meters Datum |
| G9. BFE or (in Zone AO) depth of flooding at | the building site: | ☐ feet ☐ meters Datum |
| G10. Community's design flood elevation: | | feet meters Datum |
| Local Official's Name | Title | |
| Community Name | Telephone | |
| Signature | Date | |
| Comments (including type of equipment and lo | cation, per C2(e), if applicable) | |
| | | |
| | | · |
| | | |
| | | RECEIVED DEC 2.0 2022 |
| | | 0.00 |
| | | TOWN OF LONGBOAT KEY Planning, Zoning & Building |
| | | Check here if attachments |

BUILDING PHOTOGRAPHS

ELEVATION CERTIFICATE


See Instructions for Item A6.

OMB No. 1660-0008

Expiration Date: November 30, 2022

| IMPORTANT: In these spaces, co | FOR INSURANCE COMPANY USE | | |
|--|---------------------------|----------|---------------------|
| Building Street Address (including Apt., Unit, Suite, and/or Bldg. No.) or P.O. Route and Box No. 581 Cedar Street | | | Policy Number: |
| City | State | ZIP Code | Company NAIC Number |
| Longboat Key | Florida | 34228 | |

If using the Elevation Certificate to obtain NFIP flood insurance, affix at least 2 building photographs below according to the instructions for Item A6. Identify all photographs with date taken; "Front View" and "Rear View"; and, if required, "Right Side View" and "Left Side View." When applicable, photographs must show the foundation with representative examples of the flood openings or vents, as indicated in Section A8. If submitting more photographs than will fit on this page, use the Continuation Page.




COPY OF RECORD

Photo One

Photo One Caption FRONT VIEW (10/17/2022)

Clear Photo One



RECEIVED

DEC 2 0 2022

TOWN OF LONGBOAT KEY Planning, Zoning & Building

Photo Two Caption REAR VIEW (10/17/2022)

Clear Photo Two

BUILDING PHOTOGRAPHS

ELEVATION CERTIFICATE

Continuation Page

OMB No. 1660-0008

Expiration Date: November 30, 2022

| IMPORTANT: In these spaces, cop | FOR INSURANCE COMPANY USE Policy Number: | | |
|---|--|----------|---------------------|
| Building Street Address (including A 581 Cedar Street | | | |
| City | State | ZIP Code | Company NAIC Number |
| Longboat Key | Florida | 34228 | 1 |

If submitting more photographs than will fit on the preceding page, affix the additional photographs below. Identify all photographs with: date taken; "Front View" and "Rear View"; and, if required, "Right Side View" and "Left Side View." When applicable, photographs must show the foundation with representative examples of the flood openings or vents, as indicated in Section A8.




CODY OF ROCOTO

Photo Three

Photo Three Caption LOWEST LEVEL OF EQUIPMENT - A/C UNIT (10/17/2022)

Clear Photo Three



RECEIVED

DEC 20 2022

TOWN OF LONGBOAT KEY Planning, Zoning & Building

Photo Four Caption TYPICAL VENT (10/17/2022)

Clear Photo Four